















- www.locr.com
- @ info@locr.com
- +49(0)531-48269320

#### **NORTH AMERICA:**

Randy Hardy r.hardy@locr.com +1-516-449-5154

#### **EUROPE & RoW:**


Thomas Schnettler t.schnettler@locr.com +49-531-482693-22

© locr GmbH | Bültenweg 73, 38106 Braunschweig, Germany











## **Address Assignment** & Address Optimization

- Assignment of nearest locations to a customer address
- Based on distance or travel time
- Check for duplicate or incorrect addresses



## **Travel Time, Distance** & Routing

- Calculation of estimated travel time and distance
- Calculation of route from customer to destination address



## **Address Geocoding** & Reverse Geocoding

- Enrichment of postal addresses with missing or incomplete geodata
- Determination of postal addresses from received geodata

# **LOCAL maps**

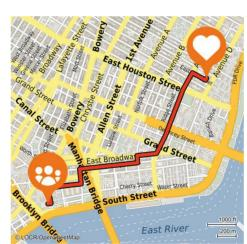
Display one or more locations with customizable Icons



# **MULTImaps**

route and surroundings visible





Combination of both: makes both

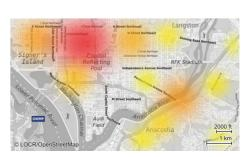






## **ISOdist**

Visualization of target areas by distance





#### **ISOchron**

Visualization of target groups according to travel time

## **HEATmap**

- Distribution and density of a selection of locations in a defined environment
- Segmentation of sales territories by a distribution of customer base