

wwwwwwww



UR

=7

8 1

ttin

© locr 2018

### TELL YOUR LOCATION STORY

PAGE 2



### THE VALUE ADD – PERSONALIZED MAPS LEVERAGE PRINTED COMMUNICATION

You may have already learned directly from your own experience that the effectiveness of direct mail as a marketing channel can be significantly enhanced through personalization.

But just adding a name and address to an otherwise static mailer is no longer enough.

To create that "mail momentum" marketers must create communications that catch the reader's eye and provide relevant information for the individual recipient.

Personalized maps – which show consumers exactly how to travel from their home to your business – are a powerful way to stand out with a printed direct mail campaign.



When used in certain kinds of direct mail campaigns, maps that are personalized to each recipient strengthen the marketing message because they are attractive, relevant and useful.


Personalized maps are also effective because they connect with the human need for context and perspective.

People can see a location in relation to their home and other points of interest that they may know and make a mental connection that aids memory and drives response.

## PAGE3 TELL YOUR LOCATION STORY



VISUAL



Visuals are a powerful form of communication – they're like an intuitive form of communicating if you will. In Marketing, visuals help the customer to engage and identify with the product. Maps in particular do the same thing with locations, they make a location more reachable and highlight how near an address really is. You literally see yourself going or driving there.

### 77% OF CONSUMERS HAVE CHOSEN, RECOM-MENDED, OR PAID MORE FOR A BRAND THAT PRO-VIDES A PERSONALIZED SERVICE OR EXPERIENCE.

PERSONAL

Maps that highlight not only a sales location but also the addressee's location immediately create a personal context. Now imagine the image itself is also customized to the recipient.



**35.5% STRUGGLE WITH** MAINTAINING TIMELI-NESS AND RELEVANCE WHEN CREATING VISUAL MARKETING.

CONNECTION

Maps give marketers a way to create visual content that provides relevant information that can easily be integrated in nearly any form of media communication channel.

Maps connect locations, immediately causing the reader to engage with the business location.

### PAGE 4 TELL YOUR LOCATION STORY



# DESTINATION

### 40% OF PEOPLE RESPOND TO (AND UNDERSTAND) VISUAL INFORMATION BETTER THAN PLAIN TEXT.

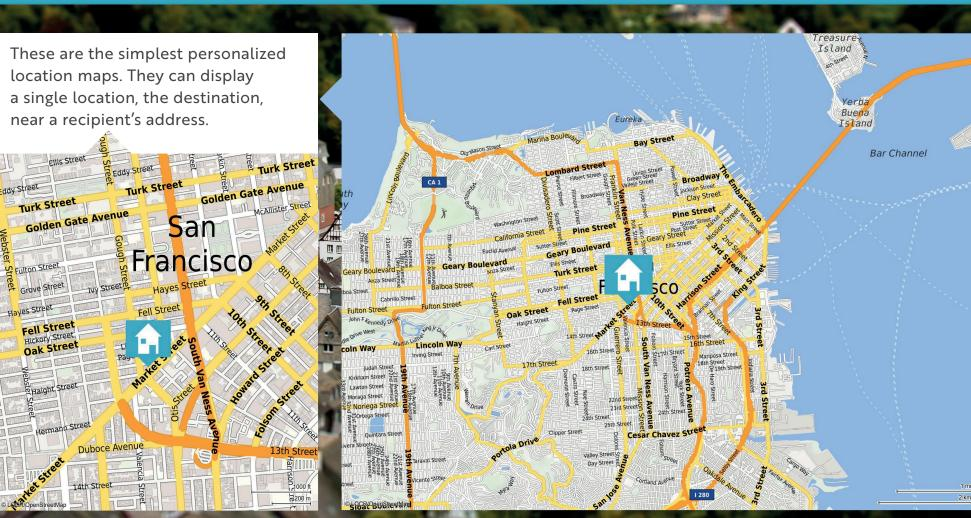
The next business location is just 3 blocks away? Put the pedestrian map on your direct mail! Is the business location in a rural or suburban area? Put the driving route on personalized maps and provide travel time and distance – because you can!

HUBSPOT FOUND THAT CALLS-TO-ACTION TARGETED TO THE USER HAD A 42% HIGHER VIEW-TO-SUBMISSION RATE THAN CALLS-TO-ACTION THAT WERE THE SAME FOR ALL VISITORS.

CALL TO ACTION

Personalized maps picture the customer's address and highlight the fastest route to a relevant business location—plus distance and driving time. It's an invitation for the customer to take the route and see if it's really "just a 3 minute walk to the best coffee place in town".

# LOCATION MAPS | LOCALmaps





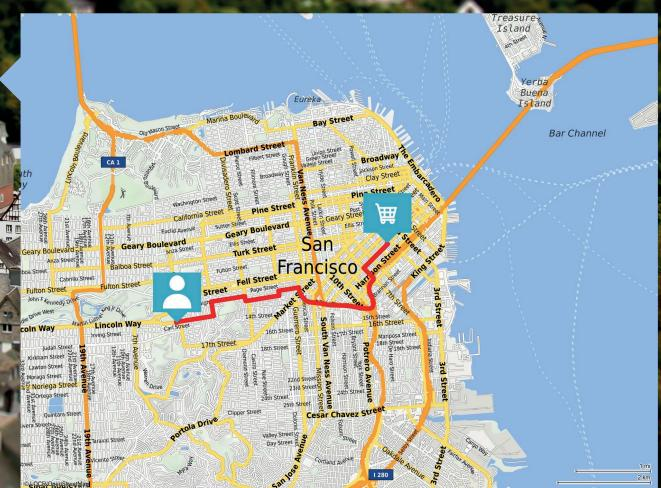
## PAGE 5 TELL YOUR LOCATION STORY

#### © locr 2018

# NAVIGATION MAPS | NAVImaps

They show a unique route from a recipient location to the destination. The route may be the shortest or the fastest driving time (which are not always the same) or a pedestrian walking route.

#### Turk Street McAllister Street Golden Gate Avenue San Francisco Fulton Street Ivy Street Grove ves Street Fell Street Fell Street Hickory Street Lity Street Page Street gtree Oak Street Haight Street Herman Duboce Avenue far 1200 h

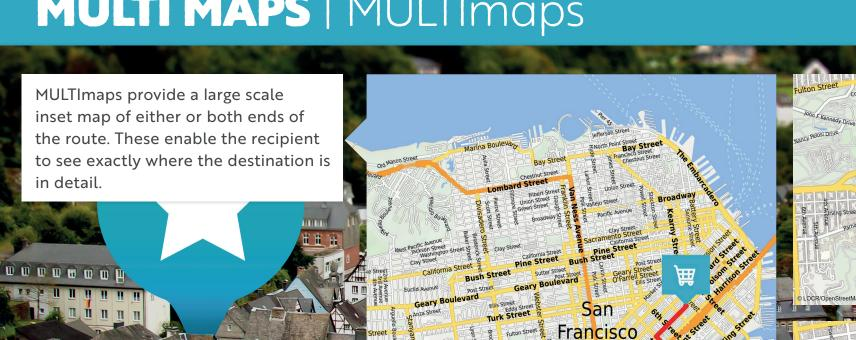




## PAGE 6 TELL YOUR LOCATION STORY

#### © locr 2018

# MULTI MAPS | MULTImaps



Fell Street

19th Street 21st Street

25th Street

26th Str

16th Stree

Cesar Chavez Street

1280

d

2000 ft

1<mark>.</mark>kr

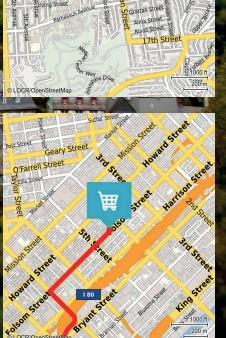
Street Oak Street

Street

Clipper Street

rtola Driv

© LOCR/OpenStree





Oak Street

Carl Street

#### **TELL YOUR LOCATION STORY** PAGE 7

## PAGE 8 TELL YOUR LOCATION STORY

Hoboken

1st Stree

STYLE 1

Paur Croxton

Grand Street

Communipaw

Audrey Zapp Driv

lersey

City

incoln High

Greenvi



This style is for colorful maps in which the major roads are strongly highlighted and terrain types are gently shaded for a 3D effect. They are more suited to larger areas to show the major routes between cities and towns as well as any custom coloring of a route in a NAVImap.

The coloring of all the main roads in this style is in familiar orange or yellow shades. When used for LOCALmaps or NAVImaps, any pins or custom routes in contrasting colors will clearly stand out.

**STYLE 2** 

New

Corlears Jook Park

> This is a 2D style which flattens out the terrain shading and also reduces the contrast between background colors. It has been optimized by locr to help brand logos and travel routes stand out very well. It is the most popular style for direct mail designs.

**STYLE 3** 

Queens Boulevard

1 4 9 5

Skillman Avenu

Flushing Avenue

Myrtle Avenue

Ayrtle Avenue

## PAGE 9 TELL YOUR LOCATION STORY

#### locr GEOservices & MAPS





**STYLE 5** 

This style emphasizes the shading of mountainous areas for an attractive 3D effect. It can be used to add interest in direct mail maps where there are longer distances or less urbanized areas involved. For cartographic applications such as photobooks or tourism maps this style enhances the terrain of rural or wilderness areas. The terrain is more strongly colored and shaded than the roads for a dramatic 3D and "satellite view" effect. Whatever suits your campaign's design best! This maps style is perfect for minimalistic design or Black and White.

**STYLE B&W** 

### TELL YOUR LOCATION STORY

#### PAGE 10

### LOCAL DESTINATIONS AND UNIQUE ROUTES



#### Choose individual route colors matching the campaign or corporate design colors.

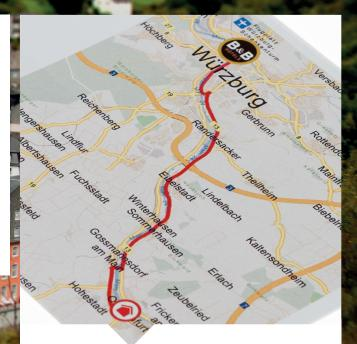
### DRIVING AND WALKING TIME OR DISTANCE ROUTE

Select locations within a driving time of 15 minutes or a distance of 10 miles or a walking time of 10 minutes.

Select the first, second

- and third nearest dealers for each subscriber.
  - Calculate distances to
- each of these dealers for each subscriber.

### CUSTOMIZING MAPS WITH BRAND ICONS



Locations can be shown with icons which can be customized with brand logos or chosen from a wide variety of our standard icons, pins and symbols.

### TELL YOUR LOCATION STORY





# **SPECIAL FEATURES OF LOCR MAPS**

田 ontgomery Stre 500 ft © LOCR/OpenStreetMap © LOCR/OpenStreetMap

The amount of detail in each map, such as place names, varies according to the scale so that maps never appear too cluttered.

Type matter, such as placenames, is never clipped at the edge of a map.

Overlapping icons or pinscan be "bumped apart" by our algorithms.





### PAGE 12 TELL YOUR LOCATION STORY



# **HOW DOES IT WORK?**

locr maps uses OpenStreetMap, enabling us to provide extensive geographic coverage down to the street level.

OSM is a rich dataset, comprising over 25 million miles of accurately surveyed roads and a huge range of geographical features which are continuously updated by hundreds of thousands of volunteer members.

And because OSM is open source data which locr converts into visually beautiful maps, using rendering styles and formats that we have designed, it means that locr maps are available under a clear and free-of-charge licensing agreement for the underlying geodata.

